

COMPARATIVE MARKET ANALYSIS

5 RESERVOIR ROAD, FRASER RISE, VIC 3336 PREPARED BY NINE REAL ESTATE, 101/2 INFINITY DRIVE TRUGANINA



Sandhya & Balakrishna Gajula 5 Reservoir Road Fraser Rise, VIC, 3336

Dear

RE: Property Appraisal

Thank you for your invitation to appraise your property and provide you with an appraisal as to what your property may be worth in today's market.

We have based this appraisal on current market conditions as well as our extensive knowledge of the property market in the local area.

Should you have any questions relating to the information contained with this document please feel free to contact me on the details below.

Thank you again for the opportunity to access your property and for considering the services of our office. I look forward to working with you soon.

Kind Regards

NINE REAL ESTATE 101/2 Infinity Drive Truganina

Email: sitaram@ninerealestate.com.au

Phone: 0430744997



5 RESERVOIR ROAD, FRASER RISE, VIC 3336



Owner Details

Owner Name(s): THE PROPRIETORS

Owner Address: N/A

Phone(s): Owner Type: Rental

Property Details

Property Type: House - N/A

RPD: 153//PS832743 (12386807)

Land Use: VACANT RESIDENTIAL DWELLING SITE/SURVEYED LOT

Zoning

Council: MELTON CITY

Features:

Area: 382 m² Area \$/m2: \$746

Water/Sewerage:

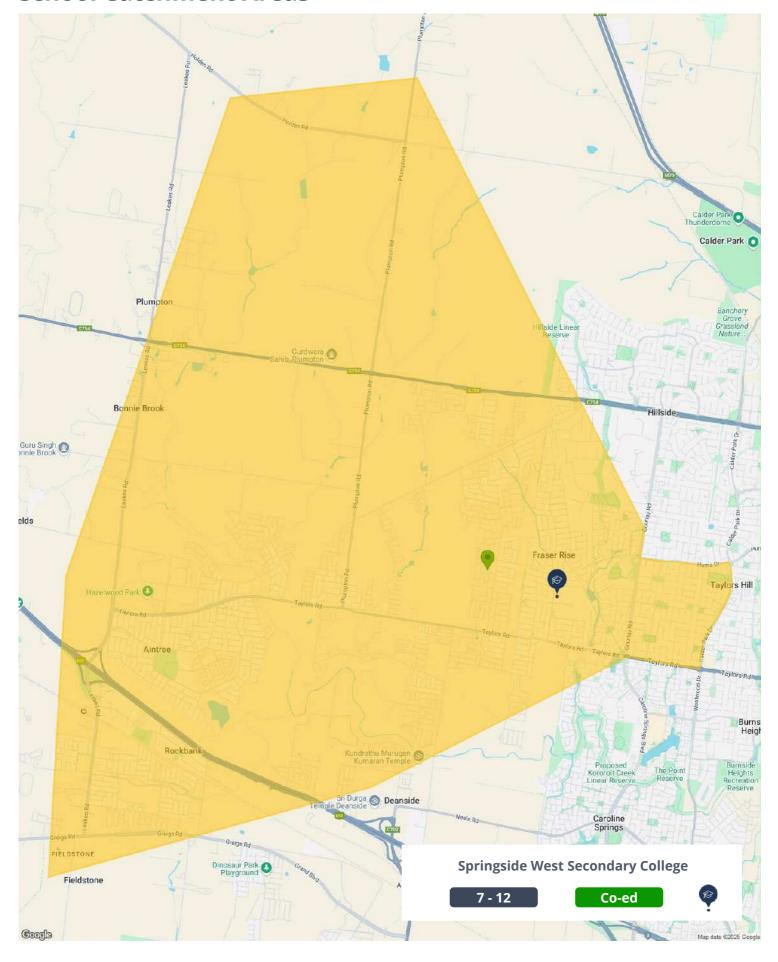
Property ID: 1512153254 / UBD Ref: UBD Ref: 187 Q10

Sales History

Sale Amount:Sale Date:Vendor:Area:Sale Type:Related:\$ 285,00017/03/2021THE PROPRIETORS382 m²Normal SaleNo



School Catchment Areas





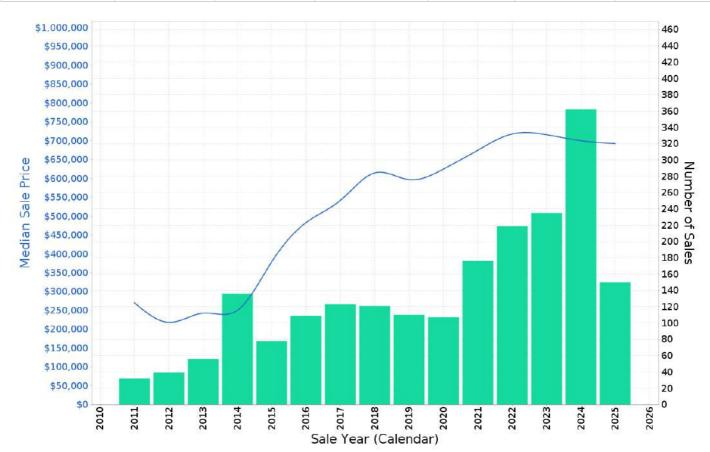
Nearby Properties For Sale





Sales & Growth Chart (House)

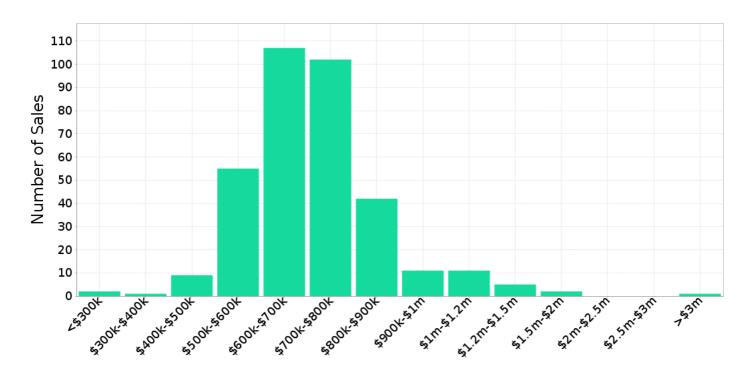
Year	No. of Sales	Average	Median	Growth	Low	High
2011	32	\$ 552,531	\$ 270,000		\$ 140,000	\$ 9,500,000
2012	39	\$ 242,200	\$ 218,000	-19.3 %	\$ 96,500	\$ 634,500
2013	56	\$ 300,698	\$ 242,500	11.2 %	\$ 107,500	\$ 630,000
2014	136	\$ 347,108	\$ 250,000	3.1 %	\$ 129,500	\$ 8,000,000
2015	78	\$ 357,004	\$ 378,969	51.6 %	\$ 127,900	\$ 617,500
2016	109	\$ 482,838	\$ 483,000	27.5 %	\$ 220,000	\$ 1,950,000
2017	123	\$ 1,234,522	\$ 542,000	12.2 %	\$ 300,000	\$ 27,500,000
2018	121	\$ 778,516	\$ 615,000	13.5 %	\$ 250,000	\$ 22,540,000
2019	110	\$ 713,958	\$ 596,500	-3.0 %	\$ 329,000	\$ 9,990,000
2020	107	\$ 626,277	\$ 625,000	4.8 %	\$ 258,000	\$ 1,250,000
2021	176	\$ 801,939	\$ 675,000	8.0 %	\$ 70,000	\$ 22,500,000
2022	219	\$ 746,249	\$ 718,000	6.4 %	\$ 310,500	\$ 1,720,000
2023	235	\$ 723,125	\$ 716,000	-0.3 %	\$ 425,000	\$ 1,450,000
2024	362	\$ 737,407	\$ 700,000	-2.2 %	\$ 125,000	\$ 7,250,000
2025	150	\$ 700,362	\$ 692,500	-1.1 %	\$ 340,000	\$ 1,520,000



© The State of Victoria owns the copyright in the property sales data and reproduction of that data in any way without the consent of the State of Victoria will constitute a breach of the Copyright Act 1968 (Cth). The State of Victoria does not warrant the accuracy or completeness of the licensed material and any person using or relying upon such information does so on the basis that the State of Victoria accepts no responsibility or liability whatsoever for any errors, faults, defects or omissions in the information supplied.

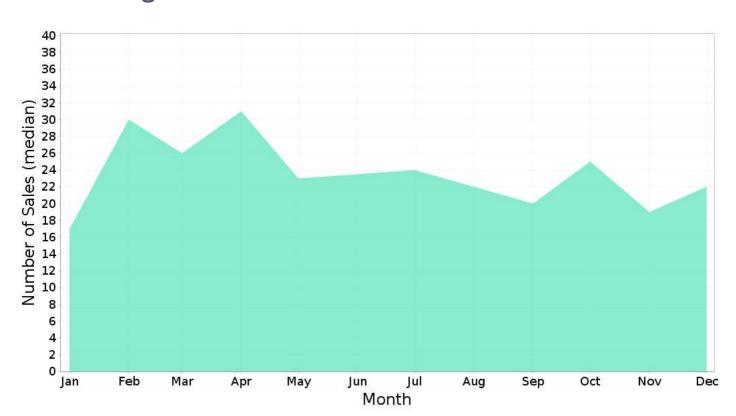


Price Segmentation



Price Range Segments

Peak Selling Periods





Comparable Properties Map wright Cct & Journey Dr Zlatan Wy Sienna Ave Mamic Byd Twair Farrier Byd Florey Ave Jass Kaur Family Day Care Olive Tree GA Kennedy Dr BARM FITNES: Kennedy Dr Foal CCt Kennedy Dr Jump Rd Ivan Wy Horseshoe Parade Mamic Byd Wilde St Ruth Wavell Pde Forrester Grove Newton Wy Equestrian St SI Gelding St Carriage Dr Sprint Rd Dr Joust Wy Wavell Pde Staff St Rd Legrange Cres Cantor St Latigo St Hawking Cres Memorial Park Playground Catchment Dr Wildlife Cct Monticiano Rd Saric St. Hawking Cres Naples St Portofino Cr Canal St City Vista Cr Yume Dr Service Rd Hume Dr Wilderness Rd Hume Dr Torrita St Basin St Treviso St Osprey Dr Galibier Parade Annecy Blvd Quaid Park Playground 🚨 City Vista Ct is Sunnybank Rd AVE Sarenne Way Rd Forclaz St Lillypilly St Paskas Dr Aubisque Cl Krateron St Peatland Rd Homebush Esp Corfu St Spinifex Rd Caleb Way Playground Skyline Rd Royale Dr Skyros Rd Roughbark St. Rd Auburn Dr Phoenix Grove Pinnacle Way Hector St Sp Versteegen St O A Dimitri St Grasssbird Parade Lando St Orbis A Petros St Dalveen Dr Rd Aria Byd Saric St For Rent For Sale Sold Fredas St on St li Cl Eaglecrest Ave Coools Rd Taylors Rd Map data @2025 Google



Nearby Comparable For Sale Properties

There are 2 properties selected within the radius of 1500.0m from the focus property. The lowest for sale price is \$740,000 and the highest for sale price is \$750,000 with a median sale price of \$745,000. Days listed ranges from 4 to 33 days with the average currently at 18 days for these selected properties.

21 KRATERON ST, FRASER RISE 3336



Property Type: House Area: 392 m²

RPD: 116//PS810919

Features: IMPROVEMENTS: FLOORBOARDS, DISHWASHER

UBD Ref: Melbourne - 187 Q13 Distance from Property: 710m







Current List Price:**\$700,000 - \$750,000** First List Price:**\$700,000 - \$750,000**

Date Listed: 05/07/2025 Days Listed: 4 Days

Listed Price Change:



21 FOAL CCT, FRASER RISE 3336



Property Type: House Area: 392 m²

RPD: 1409//PS847522

Features:

UBD Ref: Melbourne - 187 Q7 Distance from Property: 758m







Current List Price:**\$740,000 - \$795,000** First List Price:**\$770,000 - \$825,000**

Date Listed: 06/06/2025 Days Listed: 33 Days

Listed Price Change: -3.9%





Nearby Comparable Sold Properties

There are 5 sold properties selected within the radius of 1000.0m from the focus property. The lowest sale price is \$677,000 and the highest sale price is \$750,000 with a median sale price of \$720,000. Days listed ranges from 29 to 261 days with the average currently at 106 days for these selected properties.

16 CANAL ST, FRASER RISE, VIC 3336



Property Type: House Area: 294 m² Area \$/m2: \$2,303 RPD: 110//PS832743

Features:

UBD Ref: Melbourne - 187 O10 Distance from Property: 166m







Sale Price: \$677,000 (Normal Sale)

Sale Date: 02/04/2025 Days to Sell: 99 Days

Last Price: \$669,000 - \$699,000 Chg %: First Price: \$699,000 - \$749,000 Chg %: -3.1%

9 KRATERON ST, FRASER RISE, VIC 3336



Property Type: House Area: 350 m² Area \$/m2: \$2.058 RPD: 122//PS810919

Features:

UBD Ref: Melbourne - 187 Q13 Distance from Property: 785m







Sale Price: \$720,000 (Recent Advice - Sale) Sale Date: 01/07/2025 Days to Sell: 29 Days

Last Price: CONTACT AGENT First Price: CONTACT AGENT Chg %:



57 MARYANNE WAY, FRASER RISE, VIC 3336



Property Type: House Area: 349 m² Area \$/m2: \$2,077 RPD: 3150//PS900034

Features:

UBD Ref: Melbourne - 187 R7 Distance from Property: 1km





Chg %:



Sale Price: \$725,000 (Normal Sale)

Sale Date: 25/05/2025 Days to Sell: **261 Days** Last Price: \$730,000-\$750,000 Chg %: -0.7%

First Price: Contact Agent



16 JOUST WAY, FRASER RISE, VIC 3336



Property Type: House Area: 350 m² Area \$/m2: \$2,143 RPD: 1720//PS900900

Features:

UBD Ref: Melbourne - 187 Q8 Distance from Property: 673m







Sale Price: \$750,000 (Normal Sale)

Sale Date: 20/05/2025 Days to Sell: **31 Days** Last Price: \$730,000 - \$770,000 | Chg %: First Price: \$750,000 - \$780,000 | Chg %:



26 WILDERNESS RD, FRASER RISE, VIC 3336



Property Type: House Area: 356 m² Area \$/m2: \$2.011 RPD: 506//PS846185

Features:

UBD Ref: Melbourne - 187 P11

Distance from Property: 159m







Sale Price: \$716,000 (Normal Sale)

Sale Date: 25/02/2025 Days to Sell: 109 Days

Last Price: \$700,000 - \$750,000 Chg %:

First Price: \$740,000 - \$760,000 Chg %: -3.2%



© The State of Victoria owns the copyright in the property sales data and reproduction of that data in any way without the consent of the State of Victoria will constitute a breach of the Copyright Act 1968 (Cth). The State of Victoria does not warrant the accuracy or completeness of the licensed material and any person using or relying upon such information does so on the basis that the State of Victoria accepts no responsibility or liability whatsoever for any errors, faults, defects or omissions in the information supplied.



5 RESERVOIR ROAD, FRASER RISE, VIC 3336



Appraisal Price

This market analysis has been prepared on 08/07/2025 and all information given has been based on a current market analysis for the property listed above. Based on this, we believe this property to be estimated in the following range:

\$682,000 to \$750,000

Contact your agent for further information:

Name: NINE REAL ESTATE

Mobile:

Office: NINE REAL ESTATE
Office Phone: 0430744997

Email: sitaram@ninerealestate.com.au